

Risk assessment for drones operations

16th of November 2018 Catherine Ronflé-Nadaud

DGAC /DSNA /DTI

• French Air Navigation Service Provider

- is responsible for delivering Air Traffic control services within the French metropolitan airspace (800.000 km2) and overseas dependencies
- handles roughly 2.8 million flights a year more than 80 control towers, 7 ACC (2 overseas, 5 in ECAC airspace).

DTI (DSNA Technical and Innovation center)

- contributes to the definition and upgrade of CONOPS, associated systems and services
- has participated as a leader or contributor in more than 70 projects during SESAR steps 1&2 (2009/ 2013)











Outline

Introduction

Drone European regulation

Operational risk assessment

Navigation, GNSS ... requirements

Conclusion









Introduction

UAS* in the airspace

	High Altitude UASs	Drones sharing the airspace	Low Altitude drones
Operations	Above conventional manned aviation activities	RPAS applying IFR rules or accommodation	In parts of the airspace not (usually) open to manned aviation
C2Link	Reliable C2link + VHF relay?	Reliable C2Link + VHF relay	C2Link requirements TBD Low cost
Navigation	GNSS + IMU (Inertial Measurement Unit)	RNP (Required Navigation Performance)	GNSS + IMU + SLAM (Simultaneous Localisation And Mapping) + ?
Surveillance	TBD	Mode S / ADS-B (1090ES / UAT)	Identification, surveillance (situational awareness for the remote pilot) and tracking
Management	ATM** + accommodation	ATM + UTM*** (U-Space)	UTM (U-Space) but interface with ATM



* Unmanned Aircraft System, ** Air Traffic Management, ***UAS Traffic Management



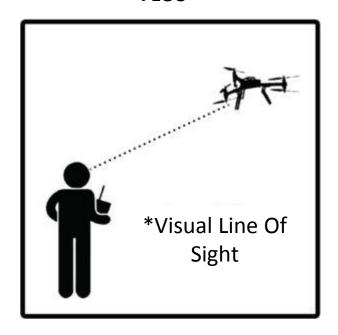




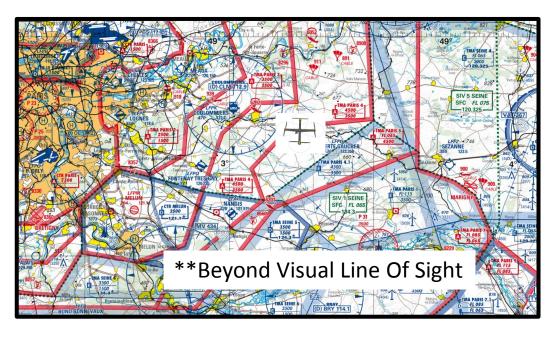
Introduction

Drones' rules other than IFR

VLOS *







The remote pilot is responsible for exercise of vigilance at <u>any time</u>:

- In VLOS, with his eyes;
- In BVLOS, using situational awareness provided by systems (sensors on-board or from UTM/ATM)









Outline

Introduction

Drone European regulation

Operational risk assessment

Navigation, GNSS ... requirements

Conclusion










EASA A-NPA

A-NPA: Advanced Notice of Proposed Amendment, published in July 2015, is based on the operation risk.



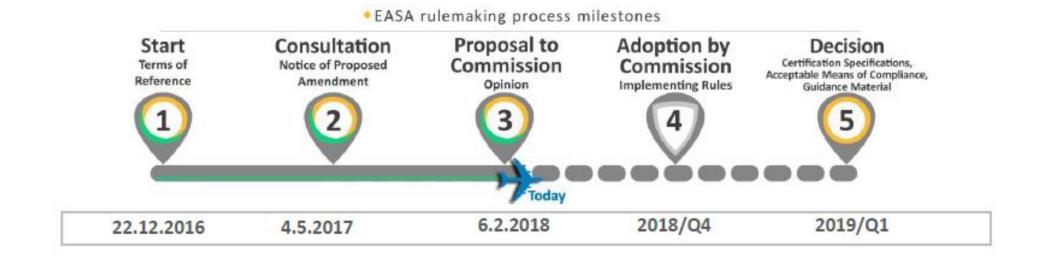








EASA Timeline for Open and Specific



European regulation for Open and Specific categories should be applicable end of 2019.









Categorization

Categories of operations

	Open	Specific	Certified
Operational approval	No	Yes	No
Type Design (TC/STC)	No	Maybe*	Yes
Certificate of Airworthiness	No	Maybe*	Yes
Conformity to Design Standard	Maybe	Maybe*	Yes
Pilot License	No	Maybe*	Yes
Operator Approval	No	Maybe*	Yes
Maintenance Approval	No	Maybe*	Yes
Production Approval	No	Maybe*	Yes

^{*-} implies that some approvals may not be mandatory depending on the outcome of the risks assessment











Navigation high level requirements (1)



- Requirements similar to manned aviation
- Access to Airspace Classes Performance based
- Remote pilot situational awareness, ATC surveillance



Certified equipments: Required Navigation Performances (RNP)









Navigation high level requirements (2)







OPEN: Low risk No involvement of Aviation Authority Simitations: Visual line of sight, Maximum Altitude, distance from airport and sensitive zones

Operations
Authorisation with operations manual
Specific qualification of drene, personnel, equipment based on safety assessment

SPECIFIC

CERTIFIED

Regulatory regime similar to manned aviation

EASA and Authority Certificates

- The remote pilot is responsible for the drone navigation with his eyes.
- But:
- Geo-awareness based on GNSS
- Geo-fencing based on GNSS
- Geo-caging based on GNSS



Margins Containment areas










Navigation high level requirements (3)



- Risk assessment for the operation
- Navigation requirements
- Access to volumes of airspace Performance based



Margins
Containment areas
UTM/ U-Space services









Outline

Introduction

Drone European regulation

Operational risk assessment

Navigation, GNSS ... requirements

Conclusion









Specific Operational Risk Assessment (SORA)

- For all UAS operations, but mainly Category Specific
- Carriage of people on board UAS is explicitely excluded
- Security aspects are excluded
- Privacy aspects are excluded



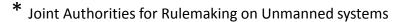
Methodology for the risk assessment in order to support the application for an approval to operate UAS





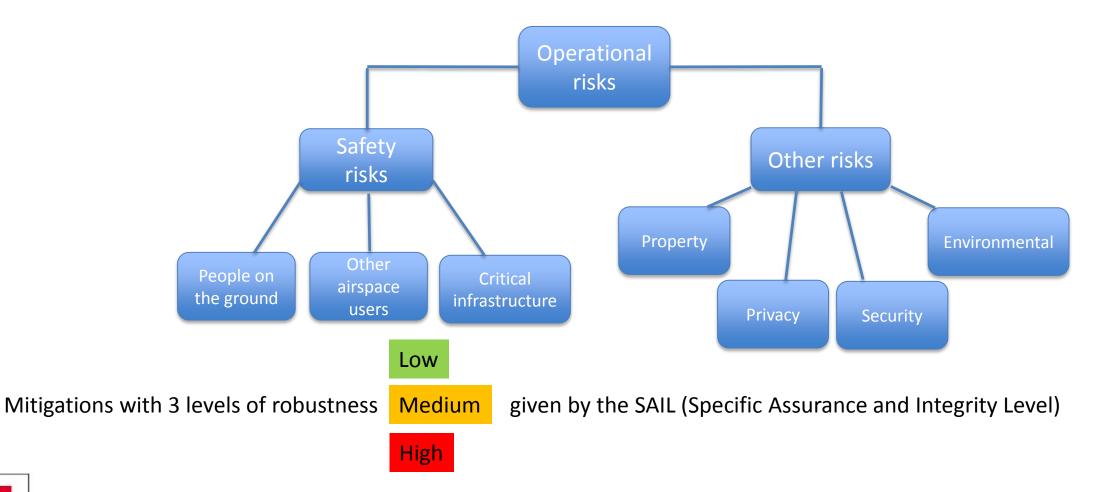






Operational Risk Assessment

SORA overview





Note: SORA has been proposed by JARUS and is still under development







Operational Risk Assessment

SORA assumptions

- Hazards considered
 - UAS operation is out of control
- Harms
 - Fatal injuries to third parties on the ground
 - Fatal injuries to third parties in the air (Mid-air collision with manned aircraft)
 - Damage to critical infrastructure
- Generic threats
 - Technical issue with the UAS

Navigation

- Human error
- Loss of safe separation
- Adverse operating conditions
- Datalink deterioration
- Deterioration of external systems supporting the UAS operation

Fire

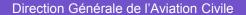






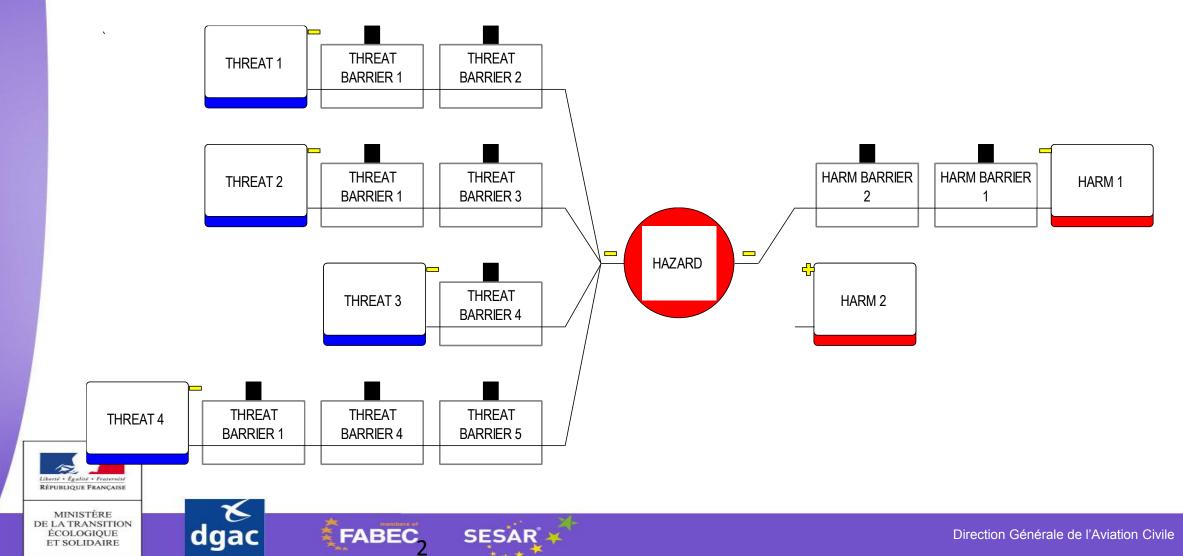






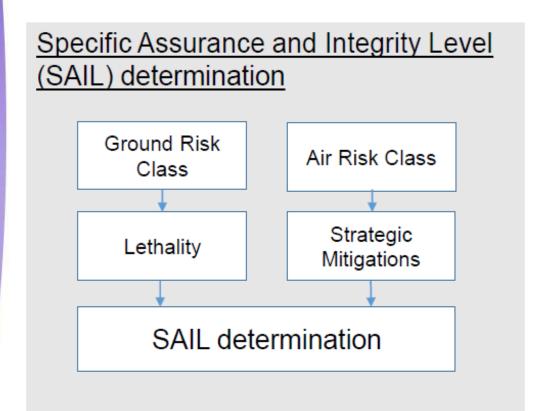
Operational Risk Assessment

SORA principles



DSNA

Specific Assurance and Integrity Levels (SAIL)



SAIL							
LIAS Lathality	Operation Ground/Air Risk Class						
UAS Lethality	7	6	5	4	3	2	1
HIGH	VI	VI	V	IV			_
AVERAGE	VI	V	IV	Ш			0
LOW	V	IV	Ш			0	0











SORA Safety objectives

- Technical issues with UAS
- 2. Operational procedures
- 3. Remote crew training
- 4. Safe design
- Deterioration of external systems supporting UAS operation
- 6. Human Error
- 7. Adverse Operating Conditions









Outline



) • Drone European regulation

Operational risk assessment

Navigation, GNSS ... requirements

Conclusion











Navigation, GNSS ... requirements

Operational procedures in SORA

OPERATIONAL PROCEDURES		LEVEL of INTEGRITY				
OPERATIONA	L PROCEDURES	Low		Medium	High	
	Comments	N/A		N/A	N/A	
	Criterion #2 (Procedure complexity which could jeopardize adherence to)	Operational procedures are complex and/or lead to a significant increase of workload of the remote flight crew and/or interactions with several entities (ATM)		Operational procedures involve the remote pilot to take manual control ¹ when the UAS is usually automatically controlled.	Operational procedures are simple	
				1 This is still under discussion since not all UAS have a mode where the pilot		
	Comments		•	rational procedures" covers:		
		Operational procedures a	- the dete	rioration of the UAS itself,		
	Criterion #3		- the deterioration of any external system supporting the			
	(Consideration of Potential Human	assignment of tagean internal check	operation	, such as systems used to:		
	Error)	staff are perform assigned tasks.	are perform - launch / take-off the UAS.			
		- kee	- make pre-flight checks,			
	Comments		- keep the UA within its operation volume (e.g. GNSS, Satellite			
			Systems, Air Traffic Management, UTM).			
					avoiding stress and increasing efficiency.	











Navigation, GNSS ... requirements

Deterioration of external systems in SORA

DETERIORATION OF EXTERNAL SYSTEMS SUPPORTING UAS OPERATION BEYOND THE CONTROL OF THE UAS		LEVEL of ASSURANCE				
		Low		Medium	High	
				The applicant has supporting evidence that the required level of performance can be achieved for the full duration of the mission.		
OSO #13 External services supporting Crite	Criteria	The applicant declares that the requested level of performance externally provided service new for the safety of the flight is according to the safety of th	ce for any ecessary	This may take the form of a Service- Level Agreement (SLA) or any official commitment that prevails between a service provider and the applicant on relevant aspects of the service	Same as Medium. In addition: • The evidence of the externally provided service performance is achieved through demonstrations	
UAS operations are				responsibility of the operator to ensures that the level		
adequate to th		of perfo		rmance of any externaly provided service necessary for		
operation		the safet		ry of the flight is adequate for the intented operation.		
				appropriate actions if real-time performance could lead to the loss of control of the operation.		
	Comments	N/A		N/A	N/A	









Navigation, GNSS ... requirements

Access to volumes of airspace

Access to volumes of airspace will be Performance Based

- Navigation requirements
- Surveillance means, Detect And Avoid
- ATM, UTM (geo-fencing, tactical deconfliction), services provided by Military.

GNSS req in terms of precision, availability, integrity and security

The SORA process should not be used to support operations in a given airspace without the UAS being equipped with the required equipment for operations in that airspace (e.g. equipment required for navigation or to ensure interoperability with other airspace users).

Up to now, RNP is well defined for IFR operations, but still need to be specified for other drones' flights. To be consistent with SORA, could be 3 levels of robustness?



Use of GNSS/ Galileo (resilience) + EGNOS/ SBAS (integrity)













- How to guaranty requirements with non-certified equipments?
- How to guaranty interoperability without standards?
- What about competency of operators, remote pilots?
- (...)

UTM/ U-Space could be part of the answer.

Cooperation between Research, Industry, Regulators is needed!

GAUSS project: Galileo-EGNOS as an Asset for UTM Safety and Security

https://www.gsa.europa.eu/galileo-egnos-asset-utm-safety-and-security









Questions?









OPERATIONAL PROCEDURES		LEVEL of INTEGRITY				
OPERATIONAL	PROCEDURES	Low	Medium	High		
OSO #08, OSO #11, OSO #14 and OSO #21	Criterion #1 (Procedure definition)	the following elements: Flight planning, Pre and post-flight inspectio Procedures to evaluate envi Procedures to cope with advoperation, when the operati Normal procedures, Contingency procedures (to Emergency procedures (to Cocurrence reporting procedures) Normal, Abnormal and Emergency p	ronmental conditions before and during to verse operating conditions (e.g. what to do ion is not approved for icing conditions) cope with abnormal situations), ope with emergency situations), and	the mission (i.e. real-time evaluation), o in case icing is encountered during the		

OPERATIONAL PROCEDURES		LEVEL of ASSURANCE				
OPERATIONA	AL PROCEDURES	Low	Medium	High		
OSO #08, OSO #11, OSO #14 and OSO #21	Criteria	 Operational procedures are not validated against a recognized standard. The adequacy of the operational procedures and checklists is declarative, except for the Emergency Procedures, which are tested. 	Operational procedures are validated against recognized standards. The adequacy of the Contingency and Emergency procedures is proved through:	Same as Medium. In addition: A competent third party validates operational procedures/checklists, flight tests and simulations. Any flight test performed to validate the operational procedures cover the complete flight envelope or be proven to be conservative.		
	Comments	N/A	N/A	N/A		









Introduction

ATM* versus UTM**





ATM

- Existing Concept of operations (CONOPS) and systems
- Services provided by Air Navigation Service Provider
- High level of safety
- High costs

UTM (U-Space)

- Need to define CONOPS and systems
- Safety and security issues
- Relationship between ATM* and UTM*
- Business model (low costs)

UTM (U-Space) = A new idea all over the world, many initiatives!!!









